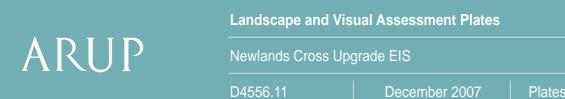



View looking east along the N7 roadway towards the junction Plate 3.1



View looking west along the N7 roadway towards the junction Plate 3.2



Plates 3.1 & 3.2



View looking south towards junction from the Fonthill Road Plate 3.3



View looking north twoards junction from the Belgard Road Plate 3.4



Landscape and Visual Assessment Plates

Newlands Cross Upgrade EIS

D4556.11

December 2007

Plates 3.3 & 3.4



View showing the visual dominant feature of the Bewleys Hotel Plate 3.5



View showing the low visual amenity value along this section of the N7 road corridor Plate 3.6

Landscape and Visual Assessment Plates

Newlands Cross Upgrade EIS

D4556.11

ARUP

December 2007

Plates 3.5 & 3.6





Plate 2 View of Newlands Villa (ID 2) from roadside, facing southeast



Newlands Cross Upgrade EIS

D4556.11

December 2007

Plates 12.1 & 12.2



Plate 3 View of farm building (ID 3), facing north



Plate 4 View of St Brigid's Cottages (ID 4), facing north-northwest



Newlands Cross Upgrade EIS

D4556.11

December 200

Plates 12.3 & 12.4



Plate 5 Mid-19th century derelict cottage (ID 5), facing south



Plate 6 ID 6 facing east-southeast



Newlands Cross Upgrade EIS

D4556.11

Plates 12.5 & 12.6



Plate 7 View of mid-20th century terrace (ID 7)



Plate 8 ID 8



Archaeological, Architectural and Cultural Heritage Plates

Newlands Cross Upgrade EIS

D4556.11

Plates 12.7 & 12.8





Newlands Cross Upgrade EIS

Plates 12.9 & 12.10



Plate II ID II & I2



Plate 12 ID 13



Archaeological, Architectural and Cultural Heritage Plates

Newlands Cross Upgrade EIS

D4556.1

December 20

Plates 12.11 & 12.12



Plate 14 ID 17



Archaeological, Architectural and Cultural Heritage Plates

Newlands Cross Upgrade EIS

D4556.11

December 200

Plates 12.13 & 12.14



Plate 15 Roadside memorial (date 1923)



Plate 16 Roadside memorial (date 1997)



Newlands Cross Upgrade EIS

D4556.11

December 200

Plates 12.15 & 12.16



Plate 18 Field to west of derelict cottage, facing west-southwest



Newlands Cross Upgrade EIS

D4556.11

December 2007

Plates 12.17 & 12.18



Plate 19 Unoccupied plot to north of Mooreenaruggan House, facing south



Plate 20 Wasteland on north side of N7 East, facing north



Newlands Cross Upgrade EIS

D4556.11

December 200

Plates 12.19 & 12.20



Plate 21 Mature trees in median, south boundary of original Dublin / Naas road, facing east



Plate 22 View along northern boundary of Newlands Golf Course, facing west



Newlands Cross Upgrade EIS

D4556.11

December 2007

Plates 12.21 & 12.22



Plate 23 View of western pasture field south of N7 road, facing east



Plate 24 View of eastern pasture field south of N7 road, facing Newlands Villa to east



Newlands Cross Upgrade EIS

D4556.11

December 200

Plates 12.23 & 12.24




Plate 25 Gate and stone pillar associated with Mooreenaruggan House, facing west



Plate 26 View west along landscaped area north of N7 road

Archaeological, Architectural and Cultural Heritage Plates

Newlands Cross Upgrade EIS

D4556.11

ARUP

December 2007

Plates 12.25 & 12.26



Plate 27 Veronica Guerin memorial at Boot Road junction



Plate 28 West gable of farm building (ID 3), showing masonry lower courses and blocked doorway



Newlands Cross Upgrade EIS

D4556.11

December 2007

Plates 12.27 & 12.28



Plate 29 Later extensions to Newlands Villa (ID 2), showing extent of fire damage

ARUP

Newlands Cross Upgrade EIS

D4556.11

December 2007