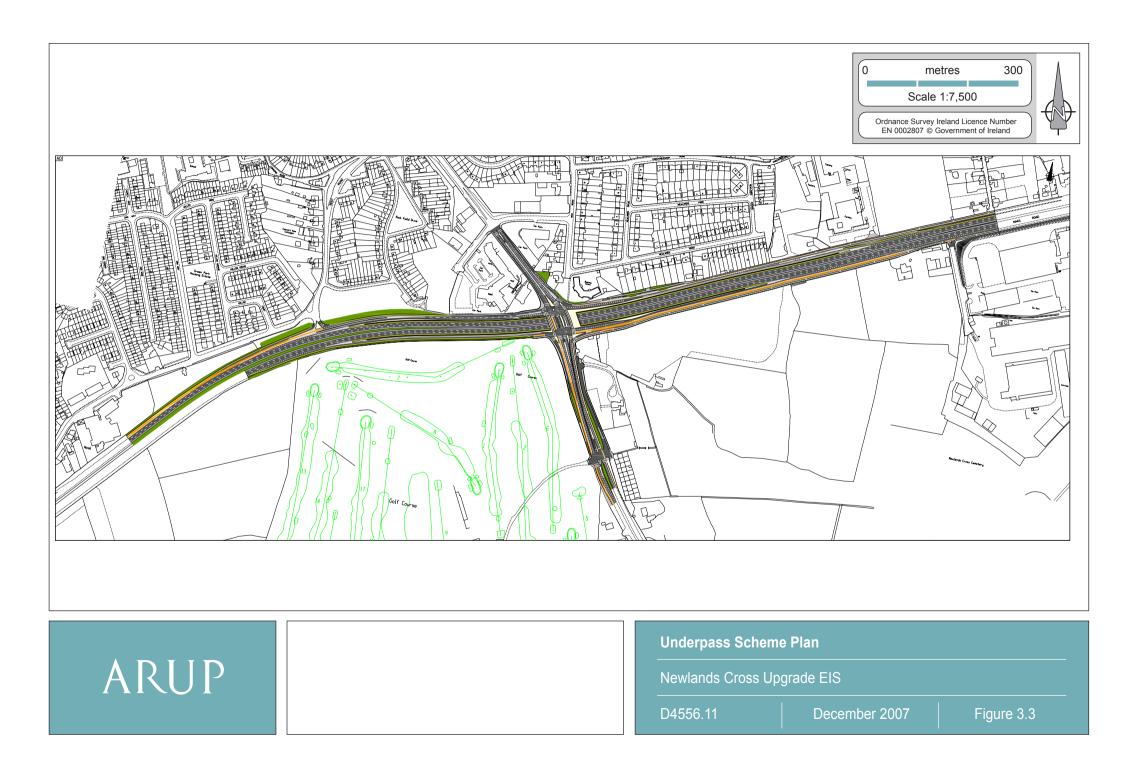


ARUP



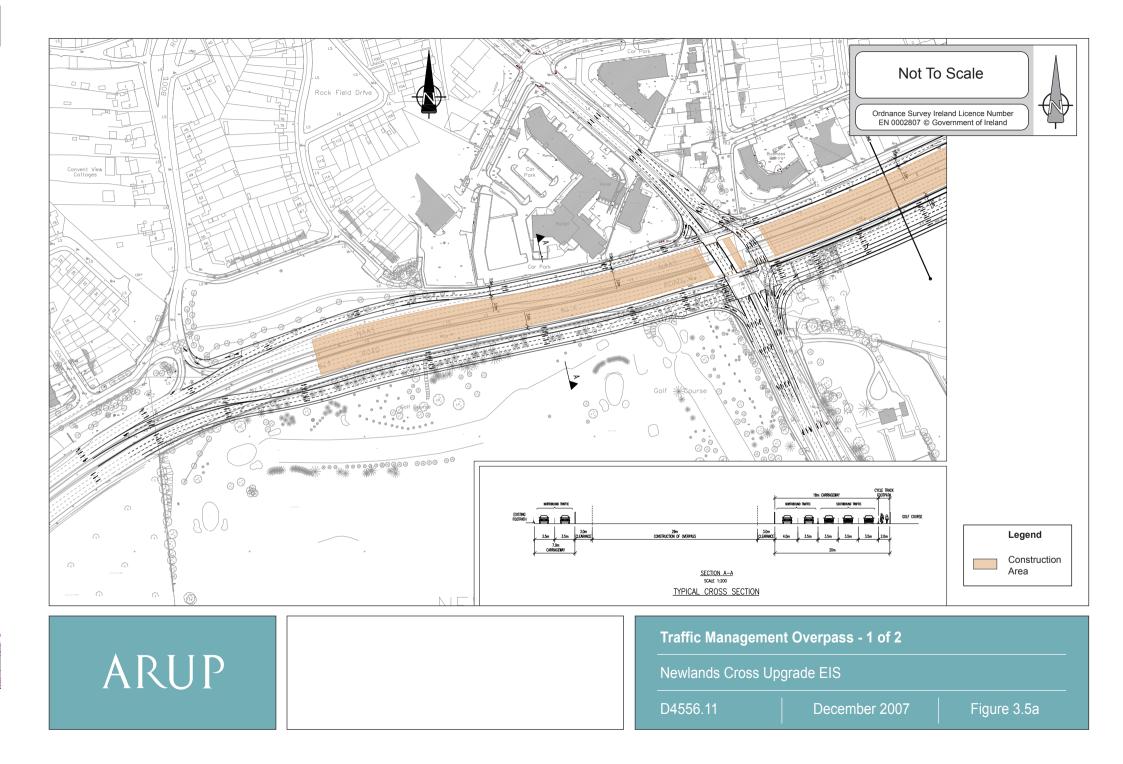


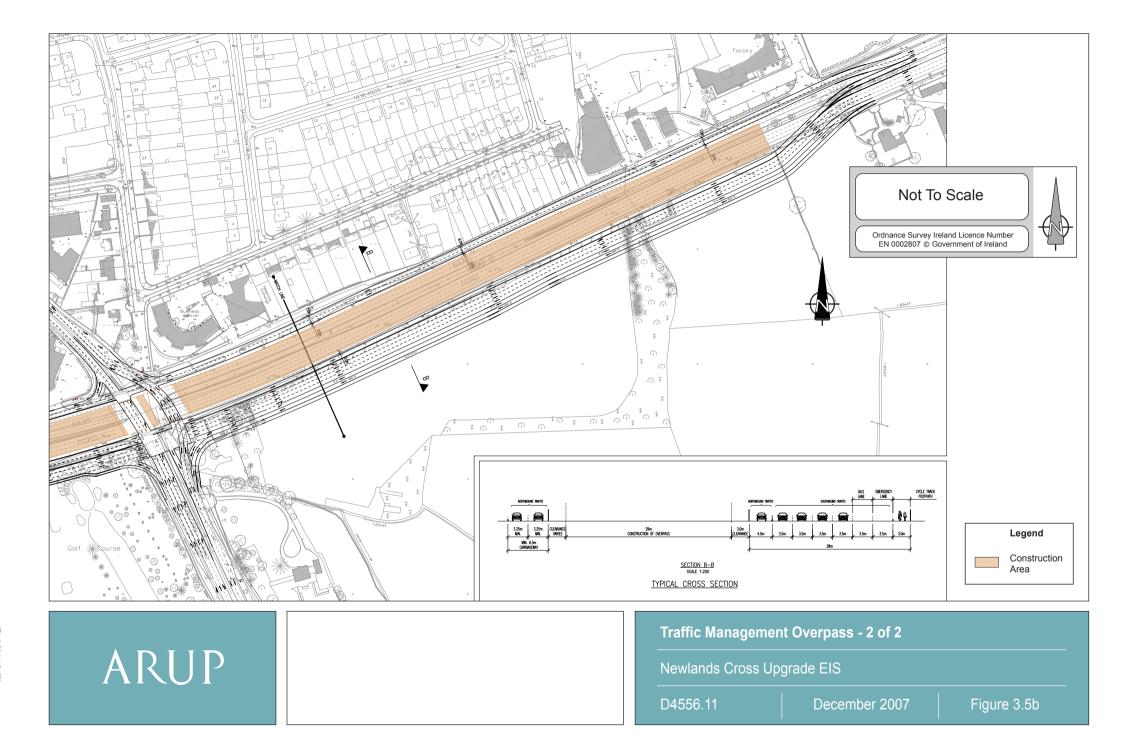
ARUP		Existing Junction Layout		
		Newlands Cross Up	grade EIS	
		D4556.11	December 2007	Figure 3.2

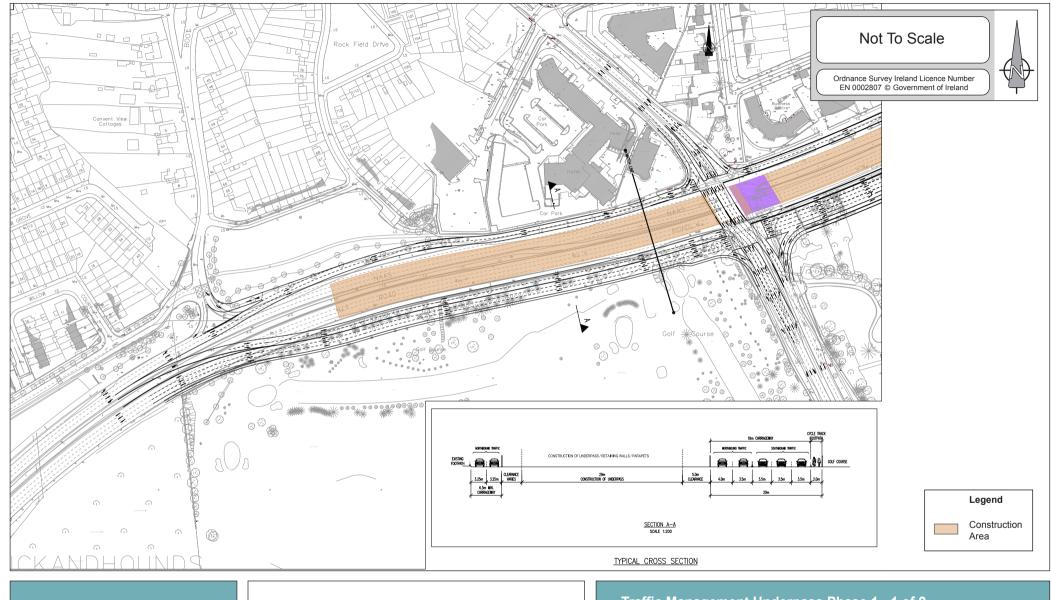




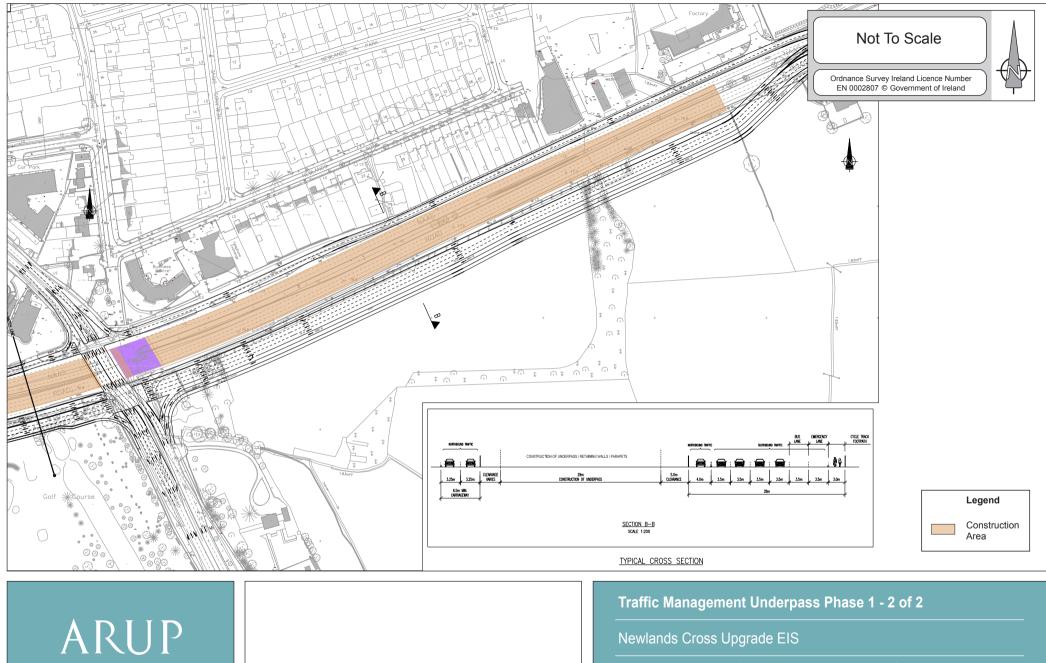
ARUP			Artists Impression – Underpass	
			Newlands Cross Upgrade EIS	
			D4556.11 December 2007 Figure 3	3.4







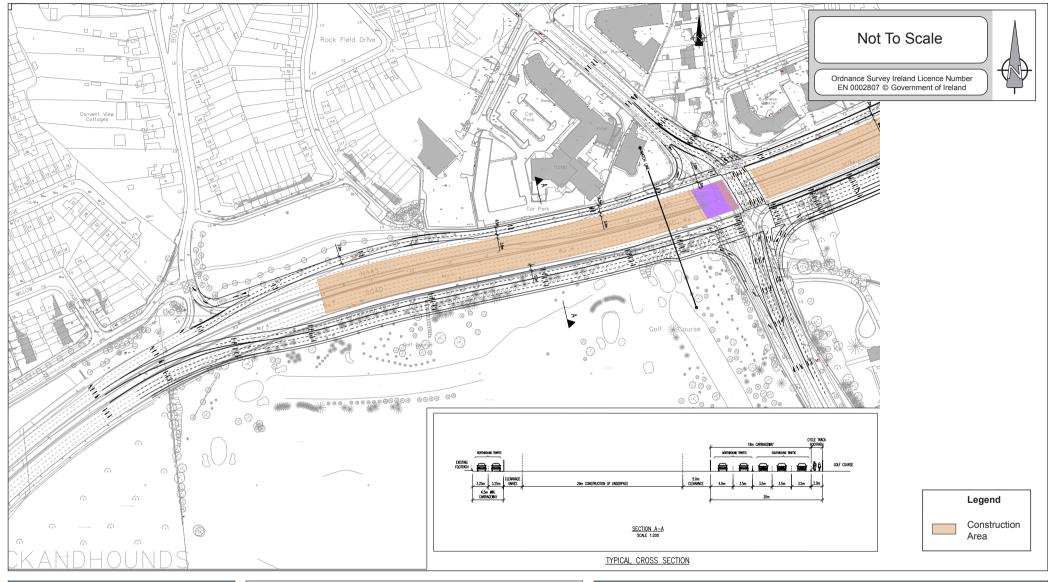




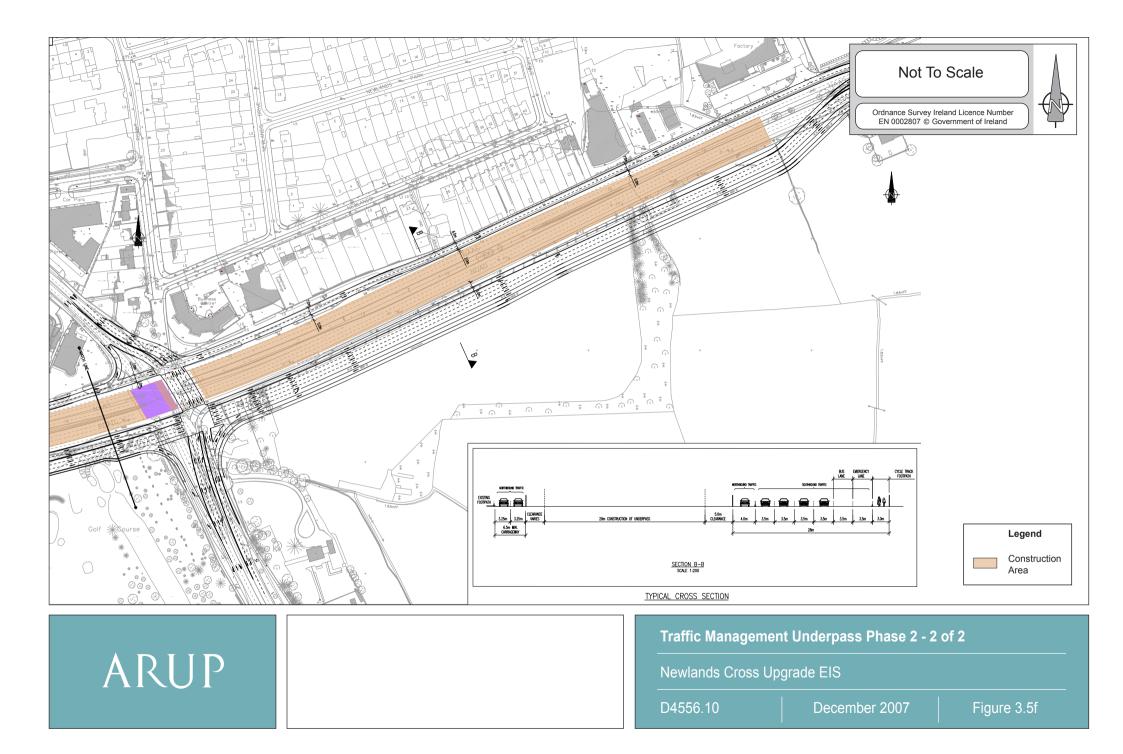
D4556.10

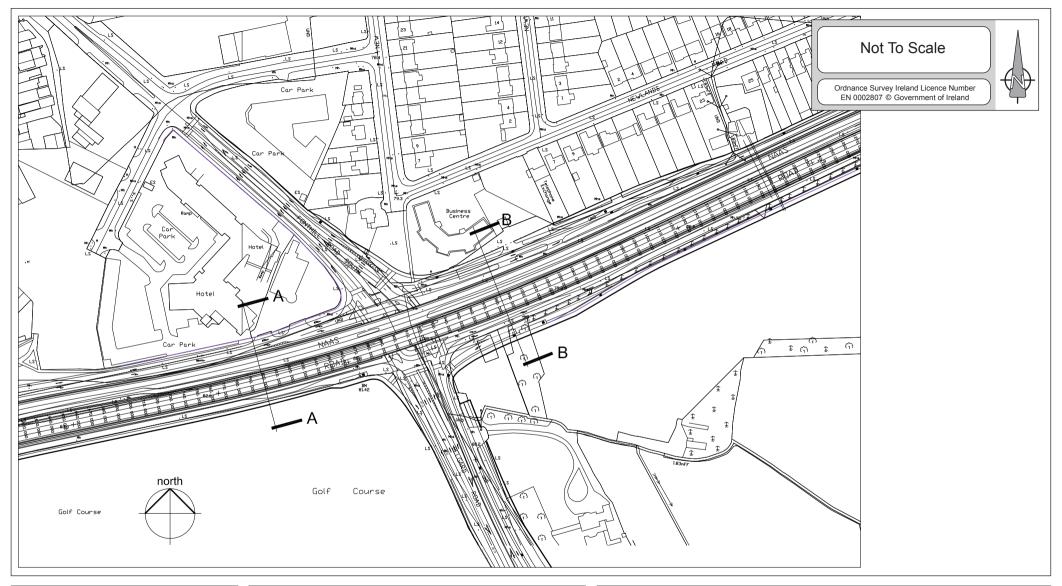
December 2007

Figure 3.5d




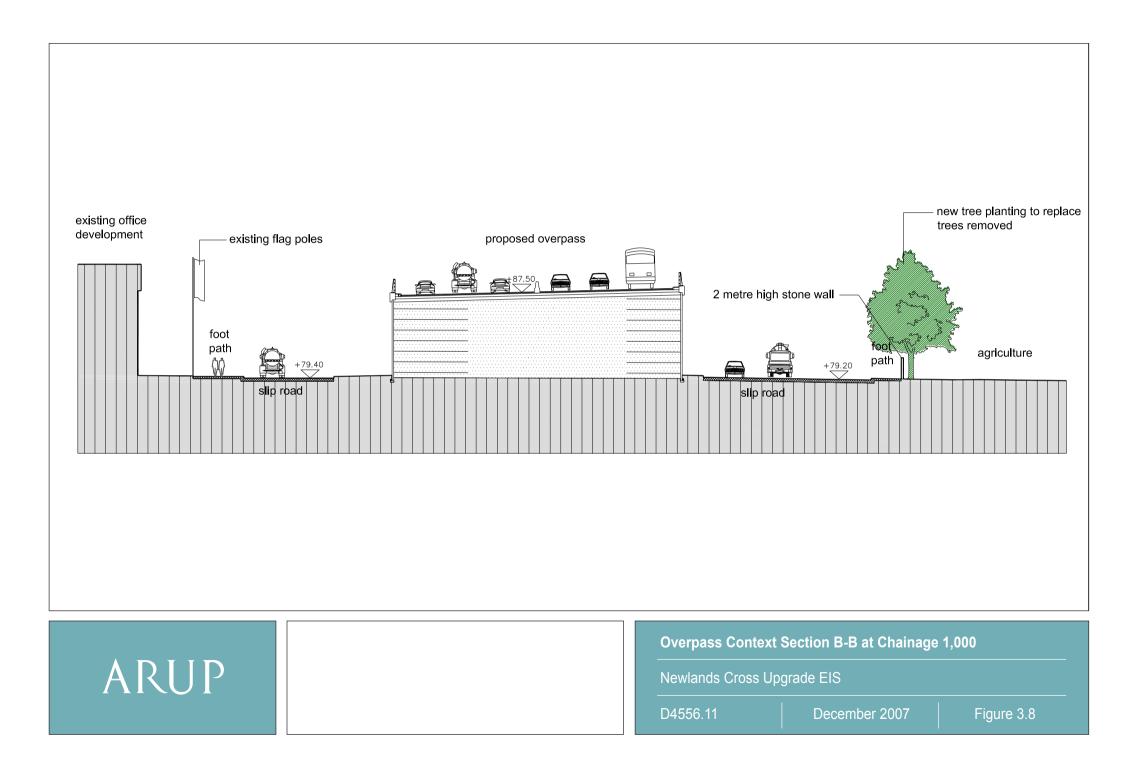


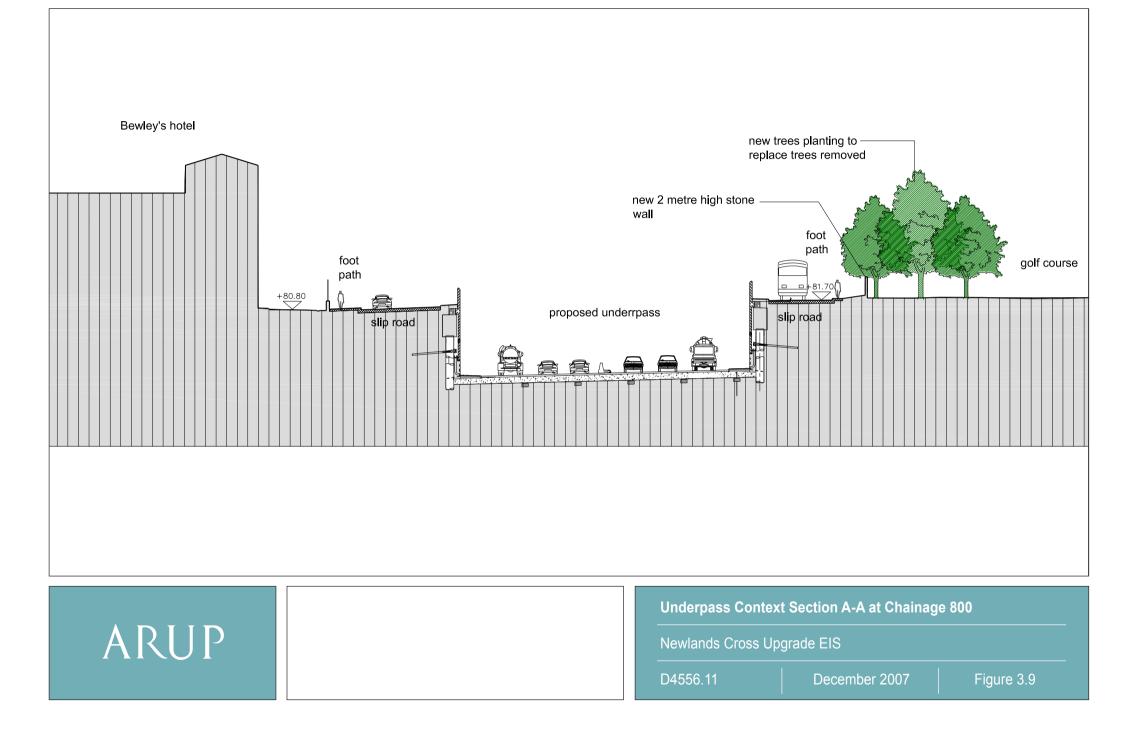


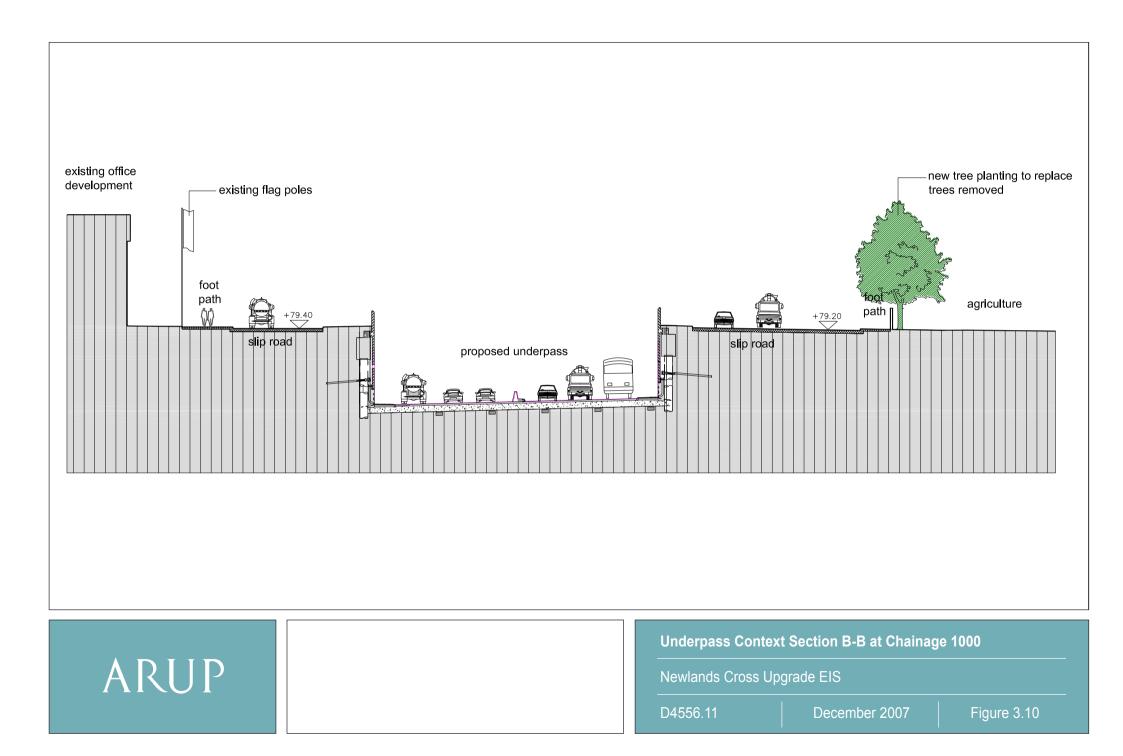












IMPACT RANKING: Note 1						
Profound Positive	Profound Negative	Profound Neutral				
Significant Positive	Significant Negative	Significant Neutral				
Moderate Positive	Moderate Negative	Moderate Neutral				
Slight Positive	Slight Negative	Slight Neutral				
Imperceptible Positive	Imperceptible Negative	Imperceptible Neutral				
DEFINITIONS: Note 1						
Imperceptible Impact: An impact capable of measurement but without noticeable consequences						
Slight Impact: An impact which causes changes in the character of the environment which are not significant or profound						
Moderate Impact: An impact that alters the character of the environment in a manner that is consistent with the existing and emerging trends.						
Significant Impact: An impact which, by its magnitude, duration or intensity alters an important aspect of the environment.						
Profound Impact: An impact which obliterates all previous characteristics						
Positive Impact: Represents a change which improves the quality of the environment.						
Neutral Impact:	Represents a change which does not affect the quality of the environment.					
Negative Impact:	Represents a change which reduces the quality of the existing environment.					

Note 1: Ranking Categories and Definitions are taken from Section 6 of the Environmental Protection Agency Advice Note on Current Practice in the Preparation of Environmental Impact Statements, EPA, September 2003

 Options Selection Matrix - Ranking Explanation

 Newlands Cross Upgrade EIS

 D4556.11
 December 2007

			CONSTRUCTION PHASE			
SCHEME EFFECTS OPTION 0 (Do Nothing)			OPTION 1 (Overpass)	OPTION 2 (Underpass)		
PLANNING: South Dublin County Development Plan				A variation to Specific Local Objective No. 52 with regard to Newlands Cross states the following: "Construct a grade-separated junction at Newlands Cross and that this Council favours an underpas on the N7 at Newlands Cross on the grounds that it may have less environmental impact than an overpass."		
DURATION OF WORKS: Construction Duration			Up to 2 years	Up to 3 years		
IMPACT OF CONSTRUCTION ON ENVIRONMENT: Noise & Vibration			There will be a slight negative impact from construction activity.	Same as for Option 1 but for a longer duration with potentially greater vibration due to rockbreaking and piling		
	Air Quality		There will be a slight negative impact from construction activity.	More dust due to rockbreaking and piling. Number of Construction vehicles should be similar		
Landscape & Visual		Appropriate site hoardings will be put in place around the perimeter of the site. Car parking will be provided for construction staff on site to prevent parking on the surrounding road network. In general the visual impact will be seen as an unavoidable part of construction works. The impact will be temporary and proper site management procedures will be implemented to ensure that the works are completed on programme. Tree protection measures will be implemented to protect the trees that will not		The visual impact will be partially mitigated by site management measures and work practices. Appropriate site hoardings will be put in place around the perimeter of the site. Car parking will be provided for construction staff on site to prevent parking on the surrounding road network. In general the visual impact will be seen as an unavoidable part of construction works. The impact be temporary and proper site management procedures will be implemented to ensure that the wo are completed on programme. Tree protection measures will be implemented to protect the trees will not be removed. The removal of the existing trees will be mitigated, after construction by their replacement with trees of similar species.		
	Socio-Economic: - Journey Characteristics		Impacts for all journeys incl. pedestrians and cyclists during construction.	Same impact as Option 1 but for a longer duration.		
	- Amenity		Deterioration in journey amenity for all journeys during construction.	Same as for Option 1 but for a longer duration		
	- Severance		Traffic Management measures in particular the the splitting of the eastbound lanes into two will impact severance during construction.	Same impact as Option 1 but for slightly longer duration.		
	- Economic		Construction land take associated with both options would affect business on either side, particularly access to the car dealers, restaurant and service station as well as appeal of these businesses (incl. Bewleys) to customers. The Golf course would be directly impacted through the possible loss of greens and removal of mature trees	Construction land take associated with both options would affect business on either side, particular access to the car dealers, restaurant and service station as well as appeal of these businesses (inc Bewleys) to customers. The Golf course would be directly impacted through the possible loss of greens and removal of mature trees		
	Water		Potential to significantly impact on the water quality of Ballymount Park and the Camac River during construction. Extent of risk depends on the proximity of a construction activity to the watercourse and sensitivity of watercourse. If mitigation measures are implemented the potential risk is minimised.	As with Option 1		
MPACT OF CONSTRUCTION ON IRAFFIC:	Private Transport		Construction traffic management requirements will be similar for both schemes	Construction traffic management requirements will be similar for both schemes		
	Public Transport		Construction traffic management requirements will be similar for both schemes	Construction traffic management requirements will be similar for both schemes		
PROPERTY:	Landtake: - Temporary		Approx. 13 Ha	Approx. 13.2 Ha		
ECONOMICS:	Total Construction Cost		Approx. 53 million euro	Approx. 78.7 million euro		

ARUP



				OPERATIONAL PHASE		
SCHEME EFFECTS		OPTION 0 (Do Nothing)	OPTION 1 (Overpass)	OPTION 2 (Underpass)		
PERATIONAL ENVIRONMENTAL	Noise	Noise		With adoption of low noise surfacing and mitigation measures at 5 No. Residence nosie levels can be reduced to at least current levels.	With adoption of low noise surfacing measures noise levels can be reduced to slightly below current levels.	
	Air Quality	Air Quality		The impact will be largely similar for both options. Freeflow traffic may generate slight improvement The	The impact will be largely similar for both options. Freeflow traffic may generate slight improvement	
	Landscape & Visual			The development will be seen as a natural improvement to the road system and will be compatible with other major intersections along the N7. In overall terms, due to the localised nature of the development, the visual impact will be moderate and neutral. There will be a localised moderate and negative visual impact at the row of two-storey houses located to the north-east backing onto the N7. There will also be a localised visual impact on a small area of the Newlands Golf Course to the south. However, once the tree planting has established along the boundary of the golf course the visual impact, in this location will be slight and neutral. In addition the improvement of traffic flow through the junction will greatly reduce the visual and environmental impact caused by existing excessive slow moving traffic at the junction.	The visual impact of this option will be slight and positive, there will be no significant elements above the existing ground level and views into the openings for the ramps will be extremely localised and will not be visible from surrounding areas. Similar to Option 1 the development will greatly improve traffic flow at the junction reducing the visual clutter caused by traffic stopped at the junction on a daily basis.	
	Socio-Economic:	conomic: - Journey Characteristics Moderate positive impact for all journeys incl. pedestrians and cyclists.		Moderate positive impact for all journeys incl. pedestrians and cyclists.	Same as for Option 1	
- Amenity (Journey amenity)			Slight positive impact for journey amenity	Moderate positive impact for this option as a result of lower level of exposure to traffic for cyclists pedestrians and people waiting at the westbound bus stop.		
		- Amenity (General amenity)		Freer flow of traffic will improve air quality in the general area. However, overpass will have a slightly greater visual impact.	Freer flow of traffic will improve air quality in the general area. Visual impact of the underpass wil be slightly less than that of the overpass.	
		- Severance		Slight positive for pedestrian journeys, cycle journeys and local vehicle journeys	Same as for Option 1	
		- Economic		Reduced congestion will improve ease of access to most businesses in the vicinity of the junction. Some businesses may be affected by loss of familiarity in particular the car dealers, restaurant and service station. However, access provisions and adequate signage should mitigate these impacts.	Reduced congestion will improve ease of access to most businesses in the vicinity of the junctio Some businesses may be affected by loss of familiarity in particular the car dealers, restaurant a service station. These impacts will be greater in the case of the underpass. However, access provisions and adequate signage should mitigate these impacts.	
		- Macro Economic		National and Regional Benefit from reduction in congestion	National and Regional Benefit from reduction in congestion	
	Water			Operational risks from road runoff, winter maintenance and accidental spillage. Runoff from such sources would be split between the Camac River and Ballymount Park. If mitigation measures are implemented the potential risk is minimised.	Operational risks from road runoff, winter maintenance and accidental spillage. Runoff from such sources would be split between the Camac River and Ballymount Park. If mitigation measures are implemented the potential risk is minimised.	
OPERATIONAL IMPACT ON TRAFFIC:	Private Transport			Significant reduction in congestion	Significant reduction in congestion	
	Public Transport			Reduction in congestion assists public transport	Reduction in congestion assists public transport	
	Road Safety			Reduction in traffic conflict should reduce the accident rate	Reduction in traffic conflict should reduce the accident rate	
ROPERTY:	Landtake	- Permanent		Permanent landtake same for both options	Permanent landtake same for both options	

ARUP		Options Selection	Matrix - Operational Pha	se
		Newlands Cross Up	grade EIS	
		D4556.11	December 2007	Figure 3.11c